

FOLLY - ELEV I

FOLLY - ELEV 2

EXISTING FOLLY - ELEVATIONS I:50 @ AI



ELEVS I & 2 PHOTOGRAPHS (2021)



ELEVS 4 & I



ELEVS I & 2 (BASE)

EXISTING FOLLY TO BE RETAINED AND INCORPORATED INTO LANDSCAPE DESIGN. EXISTING FOLLY TO BE APPRAISED BY STRUCTURAL ENGINEER; STRIPPED OF VEGETATION; LOOSE STONEWORK TO BE RE-BEDDED WITH USE OF LIME MORTAR; FOLLY TO BE MADE STRUCTURALLY STABLE.

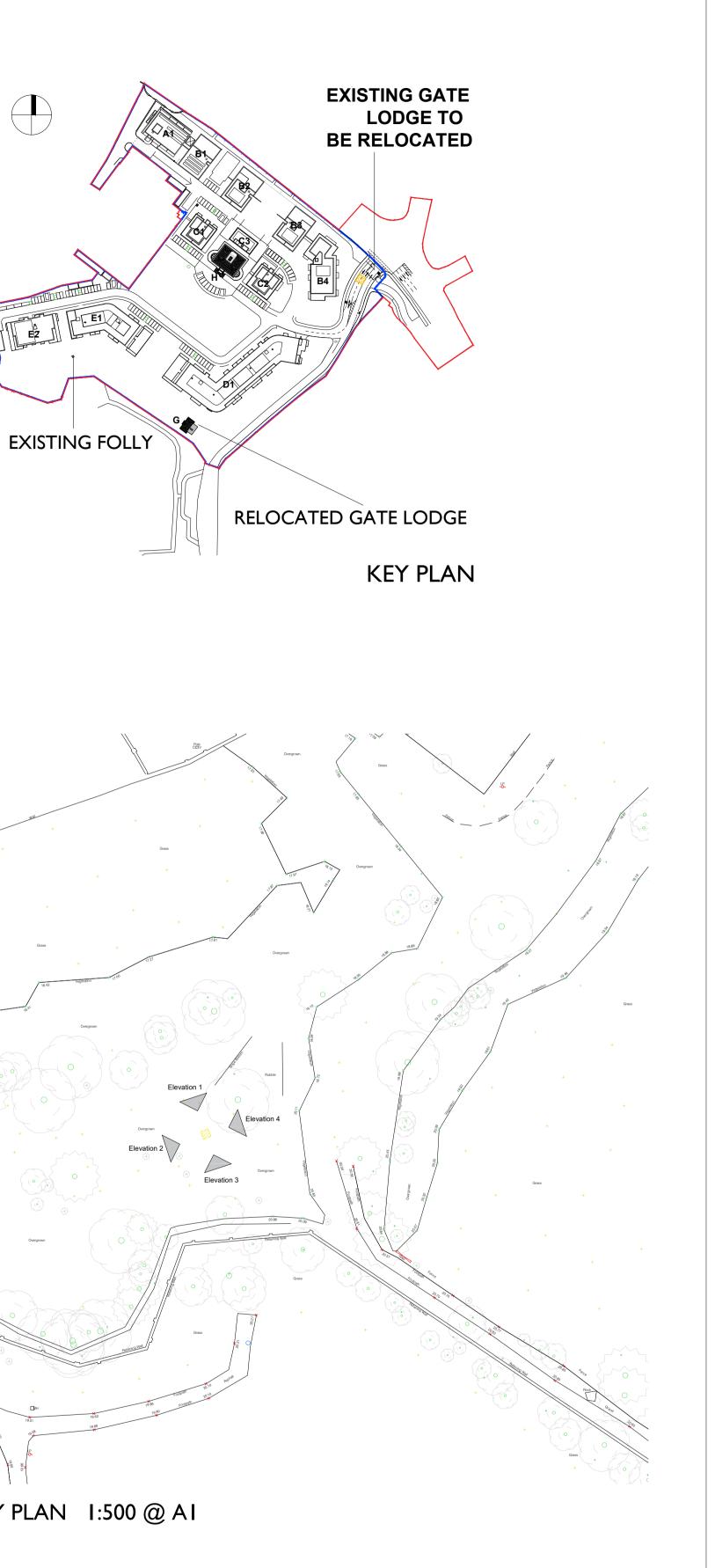
ANY PROPOSED WORKS TO BE CONFIRMED BY CONSERVATION ARCHITECT.

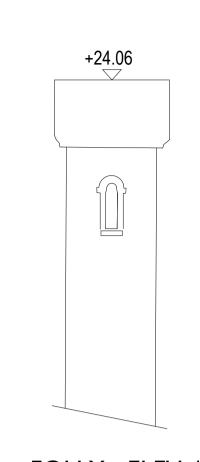
EXISTING FOLLY - ELEVATIONS & PHOTOGRAPHS



NOTE:

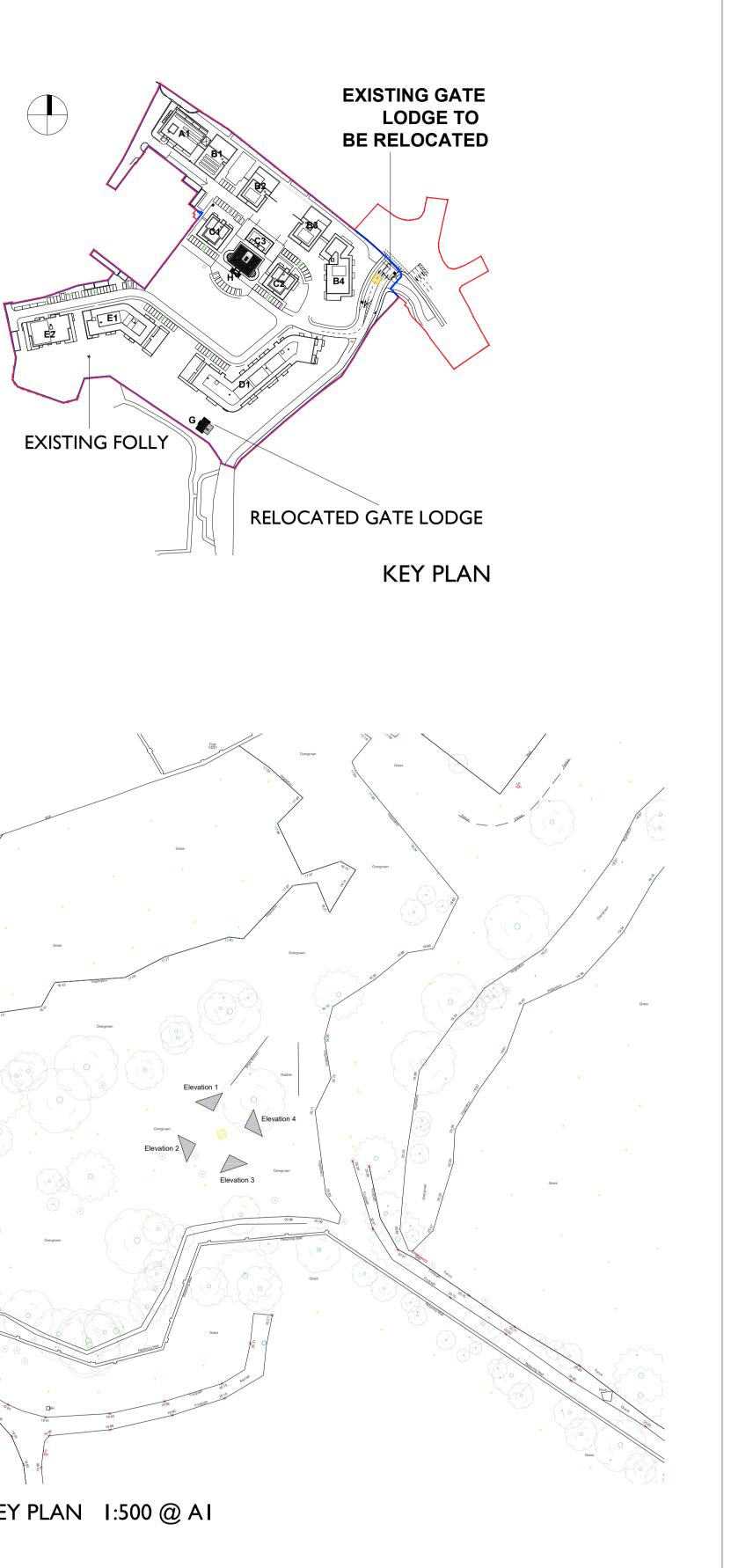
- ORIGINAL SURVEY INFORMATION FROM MURPHY SURVEYS
- DRAWING ASSEMBLED BY OMP
- DRAWINGS TO BE READ IN CONJUNCTION WITH CONSERVATION ARCHITECTS REPORT





FOLLY - ELEV 3

FOLLY - ELEV 4



ELEVS 2 & 3

ELEVS 3 & 4

PART SITE SURVEY PLAN 1:500 @ A1

D

vision Description	Date	Rev. No.	Issued by

Figured dimensions only to be used. This drawing is copyright of O'Mahony Pike Architects Ltd. All information is shared as per approved use in accordance with BS1192(2007) + A2(2016), Table 5; Standard Codes for Suitability of Models and Documents. If 'Information Approval Check' is empty, this information has been shared at S0 - WIP.

o mahony pike			Project No.:	1706A	Scale @ A1: 1:50				
			Project Lead:	DM	Date Printed: 17.12.2021				
architecture urban design email: info@omahonypike.com el: +353 1 202 7400 fax: +353 1 283 0822 www.omahonypike.com		Dublin The Chapel Mount St. Anne's Milltown, Dublin 6 D06 XN52 Ireland	Cork 26 South Mall Cork City Co. Cork T12 R2RV Ireland	Drawn By:	CF/CPI	Current Rev.:			
				Model No.:	1706A-OMP-PS03-ZZ-DR-A-1400				
				Purpose:					
Project:	Proposed SHD								
ocation:	Lands at 'St. Teresa's', Temple Hill, Monkstown, Blackrock, Co. Dublin								
Client:	Oval Target Limited								
Drawing Title:	Existing Folly Elevations & Photographs								
Drawing No.:	1706A-OMP-PS03-00-DR-A-1400								